

Government of Western Australia Department of Mines and Petroleum

Summary Data

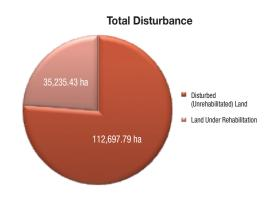


Assessment information reported for period ended 30 June 2016

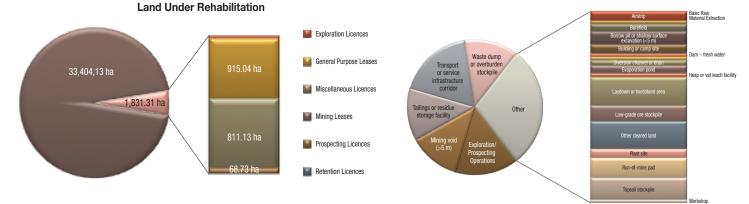
Released under section 15(3) of the Mining Rehabilitation Fund Act 2012

Total disturbances for each Tenement Type.

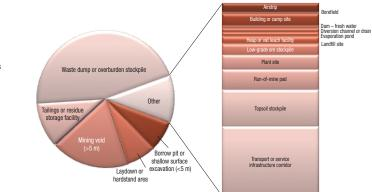
	Disturbed (Unrehabilitated) Land (hectares)	Land Under Rehabilitation (hectares)
Exploration Licences	7,736.5635	36.3999
General Purpose Leases	3,144.1467	811.1314
Miscellaneous Licences	11,086.8464	915.0443
Mining Leases	89,732.2760	33,404.1252
Prospecting Licences	643.2205	68.7316
Retention Licences	354.7402	0.0000
Total	112,697.7933	35,235.4324



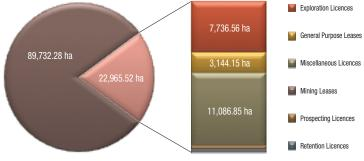
Disturbed (Unrehabilitated) Land by Category



Land Under Rehabilitation by Category



Disturbance (Unrehabilitated) Land



www.dmp.wa.gov.au

Mining Activity Type	Disturbance (ha)	Land Under Rehabilitation (ha)
Airstrip	1,572.7647	173.0805
Basic Raw Material Extraction - Processing equipment or stockpile associated with basic raw material extraction	591.9678	17.8903
Borefield	1,292.0995	21.0823
Borrow pit or shallow surface excavation (with a depth of less than 5 metres)	2,290.5543	2,535.0296
Building (other than workshop) or camp site	1,319.4753	238.4472
Core yard	157.0585	2.3530
Dam - fresh water	517.6247	42.5697
Dam - saline water or process liquor	564.5511	9.2932
Diversion channel or drain	999.3256	78.6761
Evaporation pond	1,274.9431	73.9864
Exploration/Prospecting Operations - Land (other than land under rehabilitation or rehabilitated land) that has been disturbed by exploration operations	17,032.4520	0.0000
Fuel storage facility	44.7160	17.9959
Heap or vat leach facility	621.3520	136.8727
Landfill site	172.8939	19.2391
Laydown or hardstand area	4,756.5682	2,468.5692
Low-grade ore stockpile (class 1)	1,072.9777	36.1460
Low-grade ore stockpile (class 2)	1,611.8464	191.1721
Mining void (with a depth of at least 5 metres) - above ground water level	5,647.2118	1,698.5135
Mining void (with a depth of at least 5 metres) - below ground water level	8,199.6144	4,799.3124
Other Cleared Land - Land (other than land under rehabilitation or rehabilitated land) that is cleared of vegeta- tion and is not otherwise described in this Table	4,747.8033	0.0000
Plant site	1,508.7682	293.1424
Run-of-mine pad	3,338.0418	404.8720
Sewage pond	128.4479	6.2107
Tailings or residue storage facility (class 1)	12,387.5272	2,938.7593
Tailings or residue storage facility (class 2)	1,815.3695	855.8760
Topsoil stockpile	3,760.6901	754.7975
Transport or service infrastructure corridor	20,306.2345	1,373.2086
Waste dump or overburden stockpile (class 1)	12,262.1272	13,089.6009
Waste dump or overburden stockpile (class 2)	2,322.7346	2,913.1362
Workshop	380.0520	45.5996
Total	112,697.7933	35,235.4324