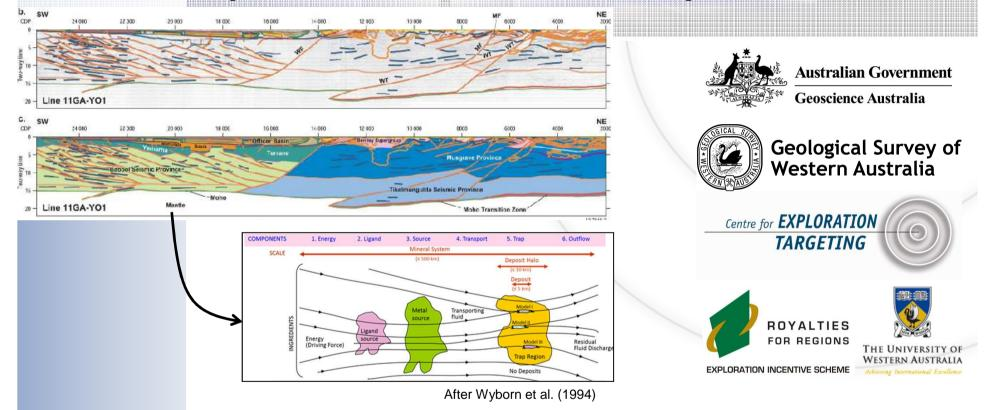
# Yilgarn-Officer-Musgrave (11GA-YO1): implications for mineral systems



#### A.R.A. Aitken<sup>1</sup>, R.S. Blewett<sup>2</sup>, R.H. Smithies<sup>3</sup> A. Joly<sup>1</sup>, R. Quentin de Gromard<sup>3</sup>, H.M. Howard<sup>3</sup>, M.J. Pawley<sup>3</sup>, N.L. Neumann<sup>2</sup>, R.J. Korsch<sup>2</sup>, I.M.Tyler<sup>3</sup>

<sup>1</sup> Centre for Exploration Targeting, School of Earth and Environment, The University of Western Australia, 35 Stirling Highway, Crawley, WA 6009

<sup>2</sup> Geoscience Australia, Cnr Jerrabomberra Avenue and Hindmarsh Drive Symonston ACT GPO Box 378 Canberra ACT 2601 Australia

<sup>3</sup> Geological Survey of Western Australia, Department of Mines and Petroleum, 100 Plain Street, East Perth, WA 6004

### Introduction

- Deep seismic reflection data provide knowledge of crustal structure, a crucial component of many mineral systems.
- YOM traverses several regions with significant potential for mineral resources but little development due to difficult exploration.
- Improved targeting is necessary to aid exploration in this vast greenfields region.
- Here we will review the potential implications of the newly imaged crustal structure for several mineral systems.

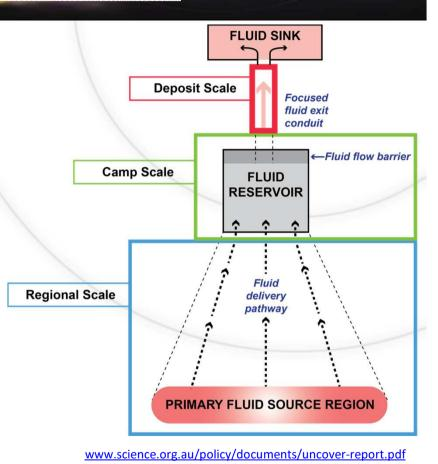












### **A holistic view of Mineral Systems**

#### Pmd\*CRC – 5 Questions

- 1) Geodynamic evolution;
- 2) Lithospheric architecture;
- 3) Sources and reservoirs of fluids and metals;
- 4) Fluid pathways and drivers;
- 5) Transport and metal depositional processes
- 6) Preservation.

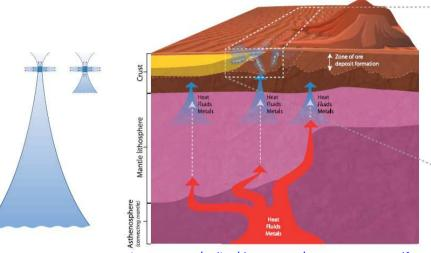
Key challenges include (McCuaig et al., 2010):

- 1 Identifying proxies for system components.
- 2 Applying these at the right scale.
- 3 Making the transition from prediction to detection.

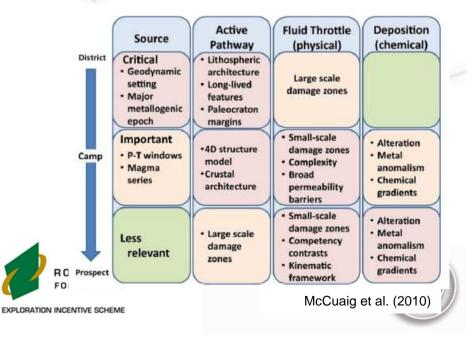








www.science.org.au/policy/documents/uncover-report.pdf

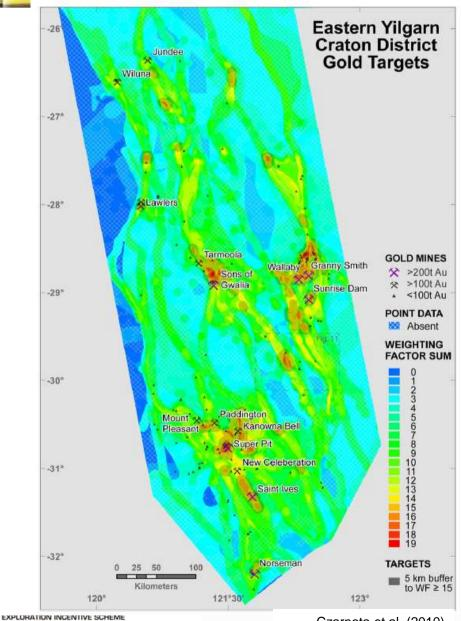


#### Archean Orogenic Gold

- Relatively well-studied system for Kalgoorlie and eastern Kurnalpi Terrane (Czarnota et al., 2010)
- Little knowledge of system for the Yamarna Terrane

#### Key Factors:

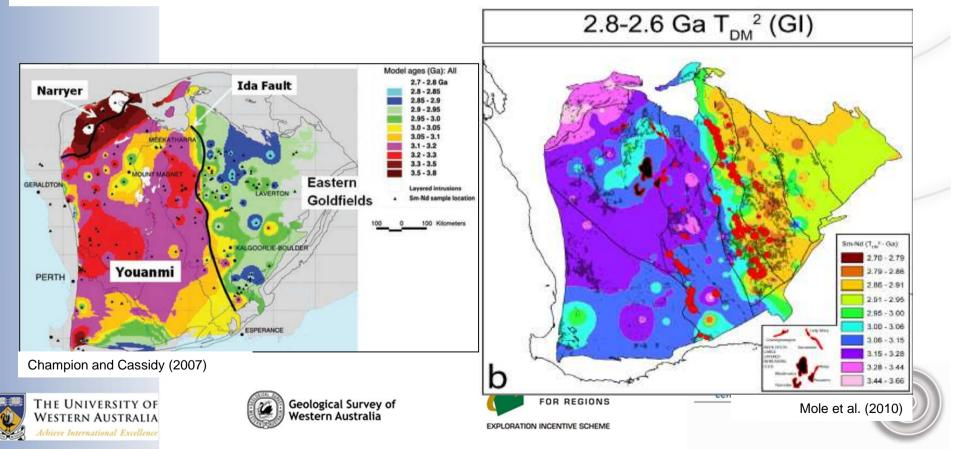
- Crustal isotopic age most well endowed regions are intermediate in age – 3.0-2.9 Ga Sm-Nd
- Crustal-scale fault networks are important pathways
- Second- and third-order structures are important for deposition
- Domes provide an additional structural focus



Czarnota et al. (2010)

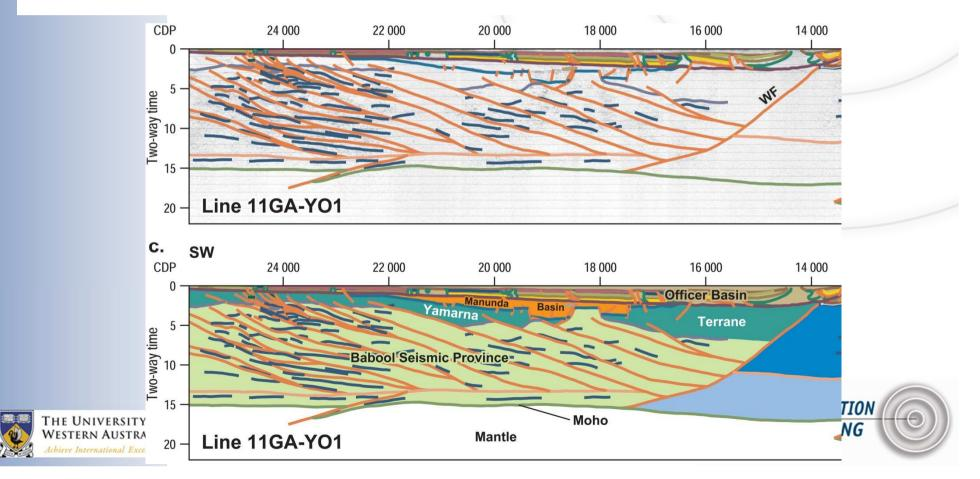
Key Factor: Crustal isotopic age – most well endowed regions are intermediate in age – 3.0-2.9 Ga (Sm-Nd  $T_{DM}$ )

Very sparse Sm-Nd isotopic data suggest that the Yamarna Terrane may be of intermediate age (2.95-2.9 Ga) (Champion and Cassidy, 2007; Mole et al., 2010)



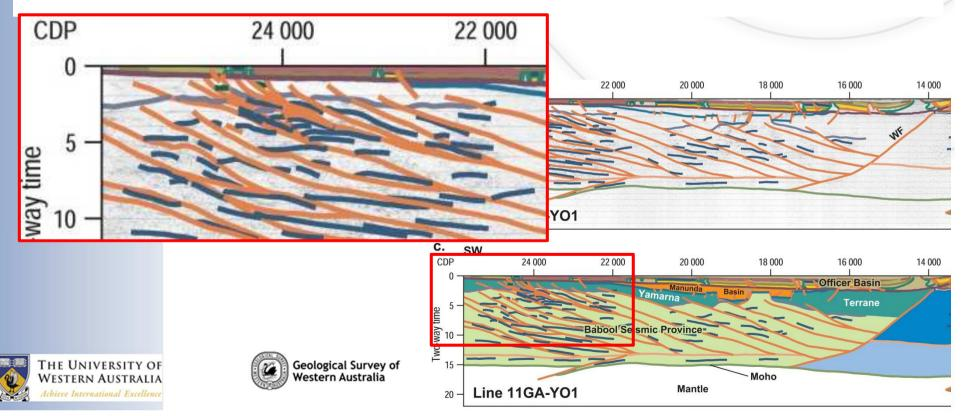
Key Factor: Crustal-scale fault networks are important pathways

- YOM Images several northeast-dipping crustal-scale shear zone systems, although none offset the Moho.
- Offsets to the Yamarna Terrane/Babool Seismic Province and S-C geometry may suggest bulk normal offset, later inverted (Korsch et al., this volume)

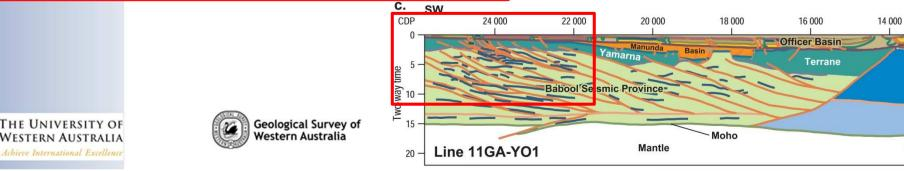


Key Factor: Second- and third-order structures are important for deposition

- The western end (CDPS 22000-25000) is associated with a broad damage zone
- Other faults may also have these features depth + seismic quality limit imaging capability



#### **Yilgarn Mineral Systems – Orogenic Gold** Key Factor: Domes provide an additional structural focus The western end (CDPS 22000-25000) is also associated with a broad structural high Several smaller anticlines exist within the damage zone CDP 24 000 22 000 22 000 20 000 18 000 14 000 5 vay time Y01 C. SW 22 000 20 000 18 000 16 000 14 000 24 000



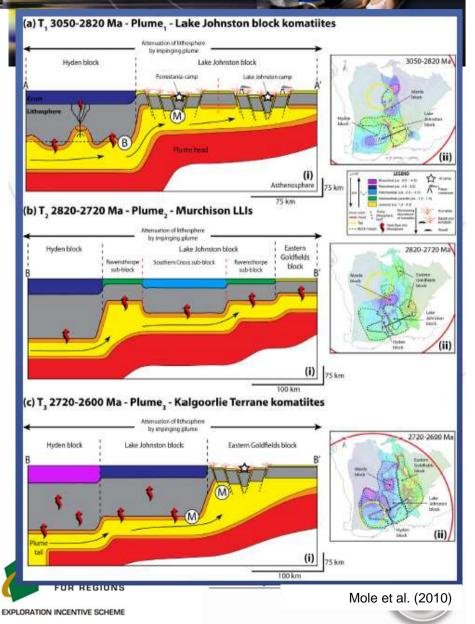
# **Yilgarn Mineral Systems - Komatiite Nickel**

#### Komatiite Related Nickel

- Relatively well-studied system for Kalgoorlie Terrane (Barnes & Fiorentini, 2012)
- Relatively few greenstone belts in the Yamarna Terrane

#### Key Factors:

- Lithospheric Architecture magma funnelled towards lithospheric discontinuities (Mole et al., 2012)
- Sustained high-magma flux rate
- Translithospheric pathways
- Sulphur Saturation crustal assimilation or otherwise



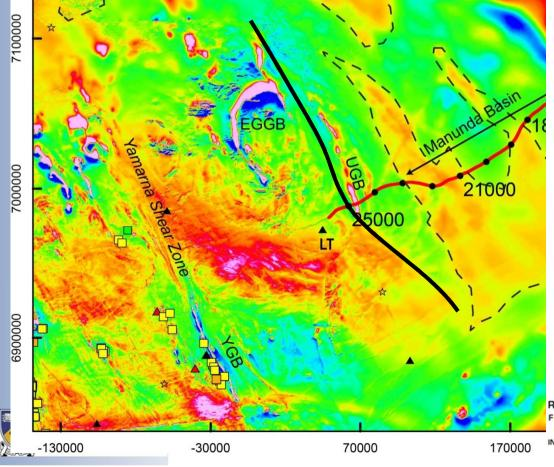




# Yilgarn Mineral Systems - Komatiite Nickel

Key Factor: Lithospheric Architecture – magma funnelled towards lithospheric discontinuities

- Greenstone Belts are the most basic expression of this
- Also requires lithospheric-scale discontinuity to allow for rapid ascent



The Ernest Giles Greenstone Belt has lithological similarities with greenstone belts in the Murchison Domain (Greatland Gold, 2010)

The unnamed greenstone belt may be similar to the EGGB – emplaced along, and/or offset by the major shear zone

The UGB is not clearly imaged in the new seismic or magnetotelluric data

ROYALTIES

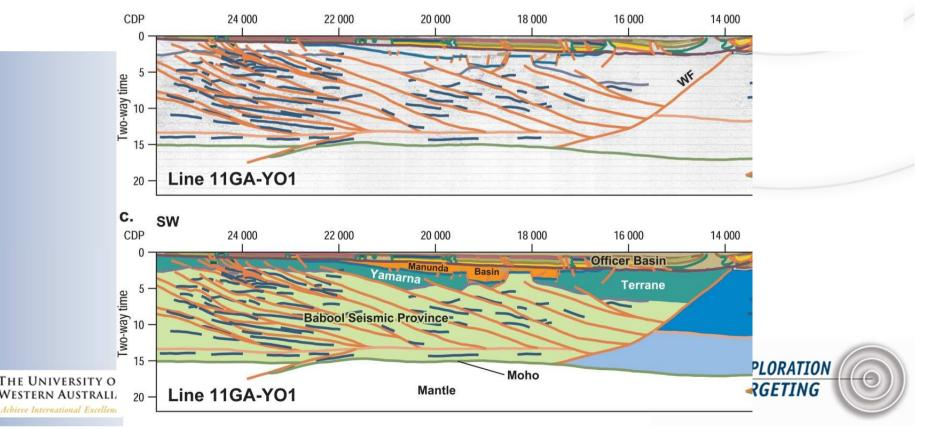
INCENTIVE SCHEME



# **Yilgarn Mineral Systems - Komatiite Nickel**

Key Factor: Translithospheric pathways

- The same faults previously mentioned may represent crustal pathways
- Lithospheric pathways are unclear
  - The Yilgarn Craton Margin is proximal at ca. CDP 14000
  - Seismic and MT Differences in the Babool Seismic Province either side of major shear zones (Korsch et al., this volume) lithospheric boundaries?

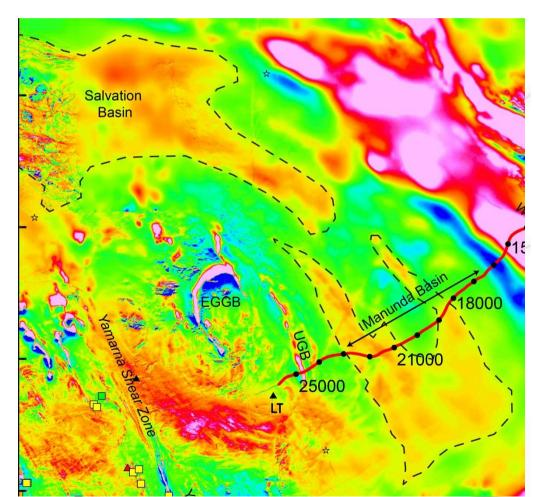


## The Manunda Basin

The depth of the Mesoproterozoic Manunda Basin on the section is probably prohibitive for economic exploration.

A correlation with the Salvation and/or Collier Basin is most likely.

- The magnetic features may represent Warakurna-LIP sills
- Equivalent to the Glenayle Dolerite?
- The Glenayle Dolerite hosts no known deposits



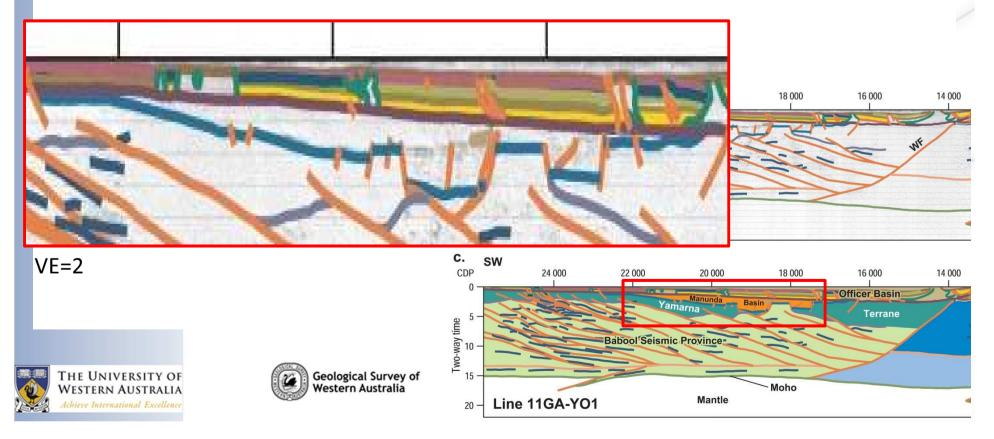




### **The Manunda Basin**

The Collier Basin hosts several shear hosted base metal (Cu) occurences/prospects (at Ilgarari and Kumarina) and manganese

The Manunda Basin may potentially contain equivalents of the relevant formations



#### Orthomagmatic Nickel-Cu-PGE

- Relatively well-studied system globally
- Focus on Nebo-Babel
- PGE potential also in Bushveld-scale layered intrusions

#### Key Factors:

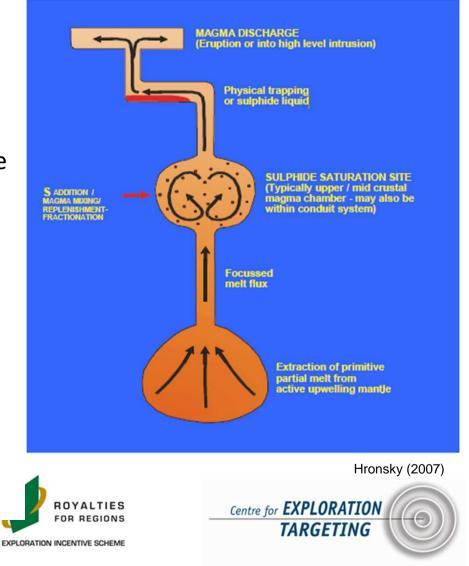
- High degree of mantle partial melting
- Dynamic crustal-scale fluid pathways
- Sulphur Saturation crustal assimilation or otherwise
- Trapping within magma conduits



WESTERN AUSTRALIA Achieve International Excellence

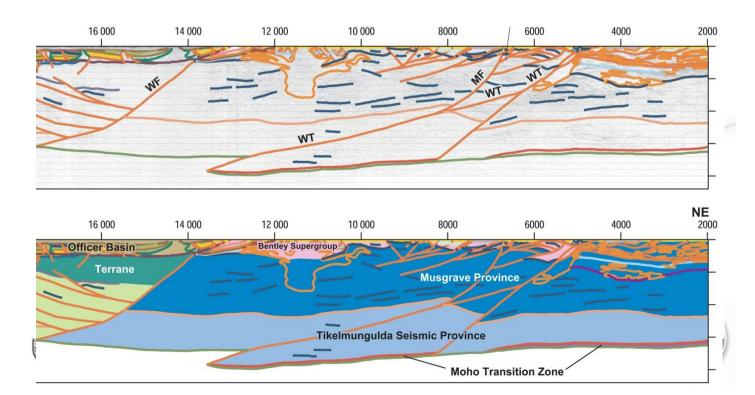


Western Australia



#### Key Factor: High degree of mantle partial melting

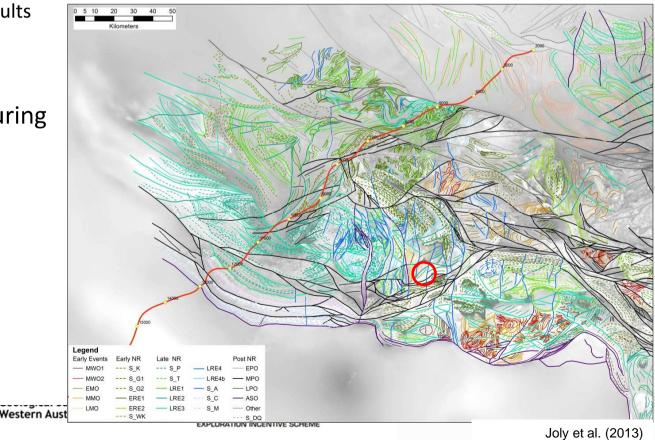
- The enormous amount of magmatism coupled with static geodynamics requires an enormous **amount** of upper-mantle melting.
- Tikelmungulda Seismic Province may indicate the extent and intensity of magmatism, may also provide a S source in the lower crust.
- Nebo-Babel parent magmas represent 5-10% partial melting (Godel et al, 2011).





#### Key Factor: Dynamic crustal-scale fluid pathways

- Several crustal-scale fault zones may be important in this system
  - •Cavenagh Fault, Mt West Fault (neither crossed by YOM)
  - •Lasseter Shear Zone (cryptic deep lithospheric fault, crossed between CDP 6000-8000)
  - •Other late-Giles Event faults
- These faults show
  changing kinematics during
  late-Giles Events





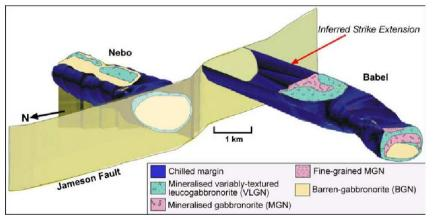
#### Nebo Babel

located in the hanging wall of the northwest dipping Cavenagh Fault, 2.5 km from the near-surface trace, aligned with the fault

The region experienced several late-Giles Event movements (Aitken et al., 2013a), all within analytical error of Nebo-Babel emplacement:

D1 – Cavenagh Fault - 10 km passive sinistral strike-slip under ~ SW-NE compression to SE D2 – Cavenagh Fault - Several kilometres normal movement under ~ NW-SE tension D3 – Jameson Fault – ~2 km sinistral strikeslip under ~ NW-SE compression or NE-SW tension

Possibly reverse movement on Cavenagh Fault immediately prior



Seat et al. (2007)

TARGETING



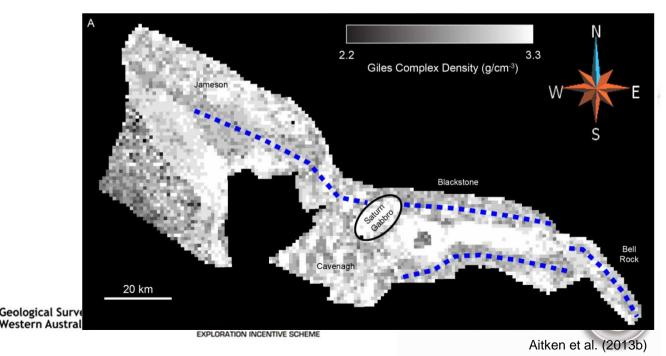






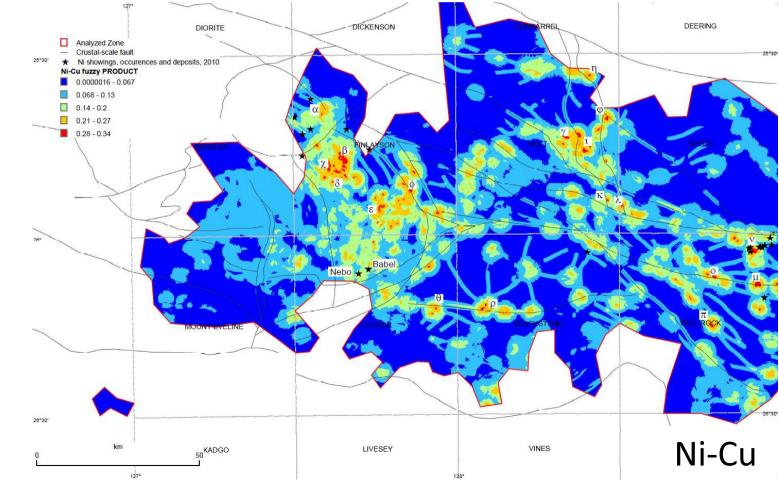
#### Key Factor: Early Rift Architecture and PGEs

- Bushveld-scale intrusions
  - Wingellina Ni laterite, also elevated PGE levels
  - Vanadiferous titanomagnetite in Jameson
  - Similarities in cumulate stratigraphy with the Bushveld Complex and Great Dyke are promising (Maier et al, in prep)



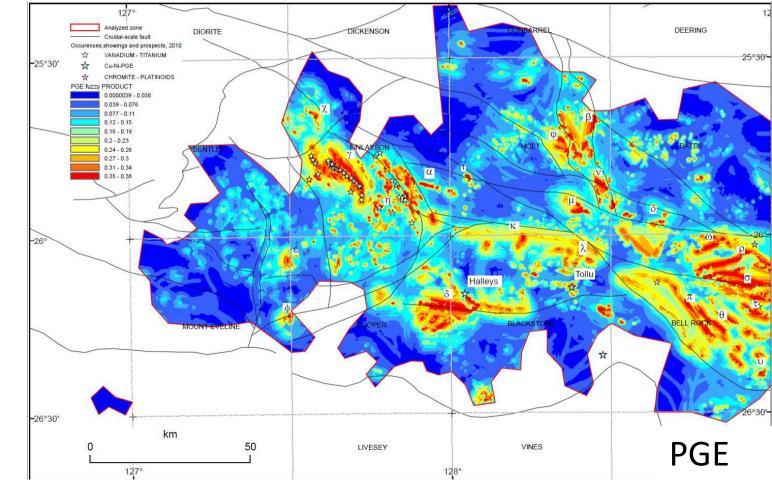


Joly et al (2013) analysed the mineral potential of the west Musgrave Province for several commodities using a knowledge driven mineral systems approach.





Joly et al (2013) analysed the mineral potential of the west Musgrave Province for several commodities using a knowledge driven mineral systems approach.



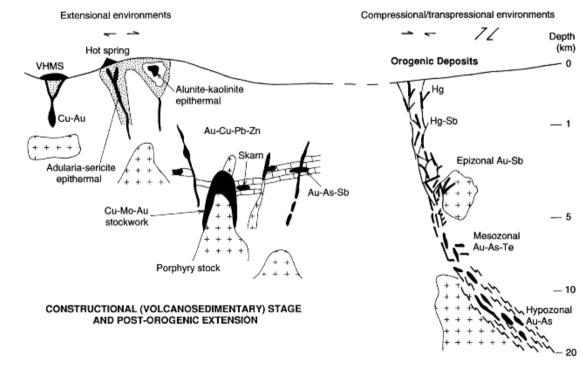


#### Hydrothermal systems in Bentley Supergroup

- Handpump (Au) recently ignited interest
- Established Cu & Pb-Zn prospects
- Local system not well known

#### Key Factors:

- Source of heat and fluids
- crustal-scale and local fluid pathways
- structural complexity
- preservation

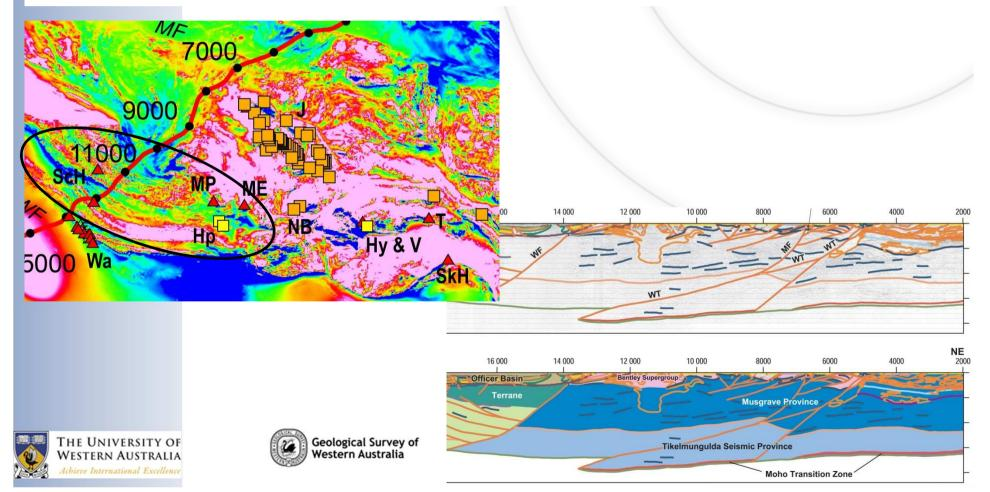


OROGENIC STAGE

Groves et al. (1998)

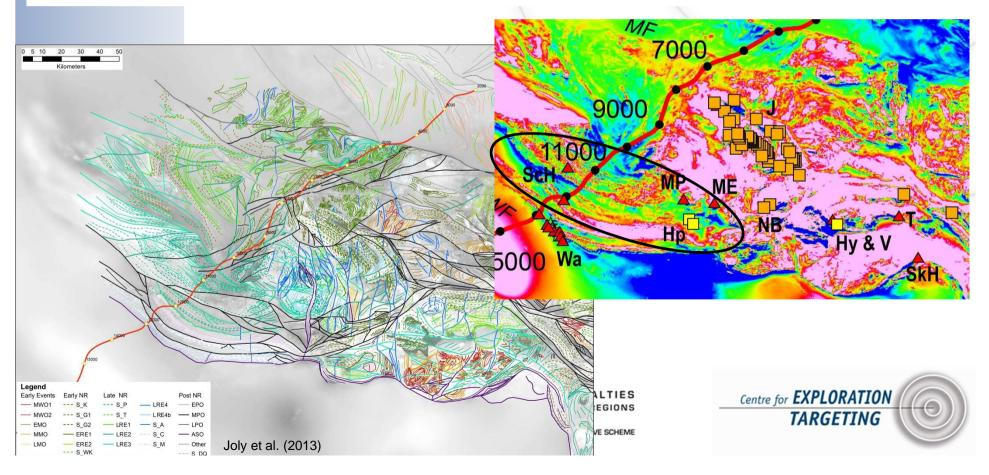
Key Factor: Source of heat and fluids

- Intrusion of Warakurna Supersuite into the Bentley Supergroup
- Evidence of widespread hydrothermal alteration



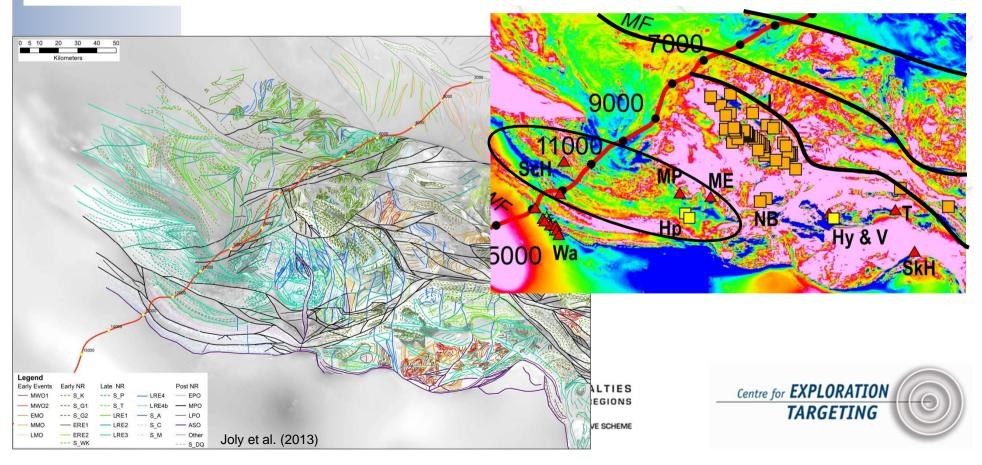
Key Factor: crustal-scale and local fluid pathways; structural complexity

- Region dominated by late-Giles event architecture
- Reactivation of early rift architecture
- Reactivated again during later events (Areyonga/Petermann/ASO)

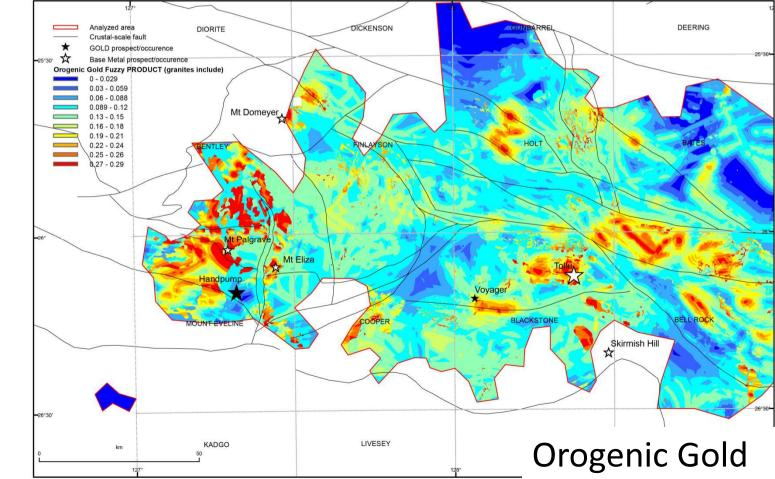


Key Factor: Preservation

- SW west Musgrave Province has been near the surface since ca. 1080 Ma
- NE west Musgrave Province was at ~8-14 kbar at ca. 550 Ma
- Preservation less likely to NE (until Woodroffe Thrust)



Joly et al (2013) analysed the mineral potential of the west Musgrave Province for several commodities using a knowledge driven mineral systems approach.





## West Musgrave Mineral Systems – IOCG

#### IOCG

Grouping of fairly diverse deposits

- Conceptually, the WMP has the ingredients
- No demonstrated examples

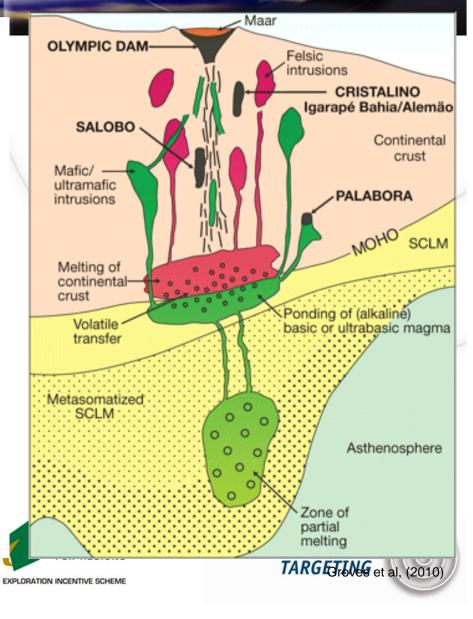
#### Key Factors:

- Craton margin
  - Winduldurra Fault
  - Paleo-collision zone (Mt West Orogeny)
- Huge thermal events> abundant Atype magmatism
  - Pitjantjatjara Supersuite
  - Warakurna Supersuite
- Many crustal scale fault zones





Western Australia



### Summary

YOM has traversed some of the least explored regions in WA. New insights include:

- Imaged major crustal structures within and beneath the Yamarna Terrane of the Yilgarn Craton and the west Musgrave Province
- Some of these are lithospheric-scale boundaries, esp the Winduldarra Fault
- Imaged the relatively thick Yilgarn crust (45 km) and very thick crust (50-60 km) beneath the west Musgrave Province.
- Imaged the existence of mid-lower crustal provinces The Babool Seismic Province and the Tikelmungulda Seismic Province
- The latter may be indicative of the magnitude of the magmatic events that characterised this region in the late Mesoproterozoic
- Identified basin geometries for several large basins, including the Talbot sub-basin of the Bentley Supergroup
- The Bentley Supergroup contains many intrusive granitic bodies, potentially important for hydrothermal mineralisation





Geological Survey of Western Australia





#### Acknowledgements

This paper forms part of ongoing collaboration between the Centre for Exploration targeting at UWA, the Geological Survey of Western Australia and Geoscience Australia. The work was funded by the federal governments Onshore Energy Security Program (http://www.ga.gov.au/energy/energy-security-program/onshore-energy-security.html) and the Western Australian Government's Royalties for Regions Exploration Incentive Scheme (http://www.dmp.wa.gov.au/7743.aspx). We thank all in these organisations for their input to the project. Wolfgang Maier and David Mole are thanked for their contributions to the orthomagmatic and komatiite related nickel sections respectively.

#### References

Aitken, A.R.A., Smithies, R.H., Dentith, M.C., Joly, A., Evans, S., Howard, H.M., 2013a. Magmatism-dominated intracontinental rifting in the Mesoproterozoic: The Ngaanyatjarra Rift, central Australia. Gondwana research xx, xxx.

Aitken, A.R.A., Joly, A., Dentith, M.C., Evans, S., Gallardo, L., Thiel, S., Smithies, R.H., Tyler, I.M., 2013b. Imaging crustal structure in the west Musgrave Province from magnetotelluric and potential field data, GSWA Report. Geological Survey of Western Australia, Perth.

Barnes, S.J., Fiorentini, M.L., 2012. Komatiite magmas and sulfide nickel deposits: A comparison of variably endowed archean terranes. Economic Geology 107, 755-780.

Champion, D.C. and Cassidy, K.F., 2007. An overview of the Yilgarn Craton and its crustal evolution. In: Bierlein, F.P. and Knox-Robinson, C.M. (editors), Proceedings of Geoconferences (WA) Inc. Kalgoorlie '07 Conference. Geoscience Australia, Record 2007/14, 8–13.

Czarnota, K., Blewett, R.S., Goscombe, B., 2010. Predictive mineral discovery in the eastern Yilgarn Craton, Western Australia: An example of district scale targeting of an orogenic gold mineral system. Precambrian research 183, 356-377.

Godel, B., Seat, Z., Maier, W.D., Barnes, S.J., 2011. The Nebo-Babel Ni-Cu-PGE sulfide deposit (West Musgrave Block, Australia): Pt. 2. Constraints on parental magma and processes, with implications for mineral exploration. Economic Geology 106, 557-584.

Greatland Gold, 2010. Proof of concept in initial drilling at Ernest Giles, A new large greenstone sequence discovered in the Eastern Goldfields of Western Australia. Greatland Gold Exploration Update 10 November 2010, http://www.greatlandgold.com/pdfs/20101110%20Exploration%20Update.pdf.

Groves, D.I., Goldfarb, R.J., Gebre-Mariam, M., Hagemann, S.G., Robert, F., 1998. Orogenic gold deposits: a proposed classification in the context of their crustal distribution and relationship to other gold deposit types. Ore Geology Reviews 13, 7-27.

Groves, D.I., Bierlein, F.P., Meinert, L.D., Hitzman, M.W., 2010. Iron oxide copper-gold (IOCG) deposits through earth histoiy: Implications for origin, lithospheric setting, and distinction from other epigenetic iron oxide deposits. Economic Geology 105, 641-654.

Joly, A., Aitken, A.R.A., Dentith, M., Porwal, A.K., Smithies, R.H., 2013. Mineral prospectivity analysis of the West Musgrave Province, GSWA Report. Geological Survey of Western Australia, Perth.

Korsch, R.J., Blewett, R.S., Smithies, R.H., Quentin de Gromard, R., Howard, H.M., Pawley, M.J., Carr, L.K., Hocking, R.M., Neumann, N.L., Kennett, B.L.N., Aitken, A.R.A., Holzschuh, J., Duan, J., Goodwin, J.A., Jones, T., Gessner, K., Gorczyk, W., 2013. Geodynamic implications of the Yilgarn-Officer-Musgrave (YOM) deep seismic reflection survey: part of a ~1800 km transect across Western Australia from the Pinjarra Orogen to the Musgrave Province, in Neumann, N.L. (editor), Geoscience Australia Record 2013/xx (this volume).

Maier, W.D., Howard, H.M., Smithies, R.H., Yang, S., Barnes, S.-J., in prep. Mafic-ultramafic intrusions of the Giles Event, Western Australia: Petrogenesis and prospectivity for magmatic ore deposits. Geological Survey of Western Australia Report.

McCuaig, T.C., Beresford, S., Hronsky, J., 2010. Translating the mineral systems approach into an effective exploration targeting system. Ore Geology Reviews 38, 128-138.

Mole, D.R., Fiorentini, M.L., Thebaud, N., McCuaig, T.C., Cassidy, K.F., Barnes, S.J., Belousova, E., Mudrovska, I., Doublier, M.P., 2010. Lithospheric controls on the localization of komatiite-hosted nickel-sulfide deposits, 5th International Archean Symposium. Geological Survey of Westerm Australia Record 2010/18, Perth, pp. 101-103.

Seat, Z., Beresford, S.W., Grguric, B.A., Waugh, R.S., Hronsky, J.M.A., Gee, M.A.M., Groves, D.I., Mathison, C.I., 2007. Architecture and emplacement of the Nebo-Babel gabbronorite-hosted magmatic Ni-Cu-PGE sulphide deposit, West Musgrave, Western Australia. Mineralium Deposita 42, 551-581.

Wyborn, L.A.I., Heinrich, C.I., Jaques, A.L., 1994. Australian Proterozoic Mineral Systems: Essential Ingredients and Mappable Criteria, In: AGSO (Ed.), The AusIMM Annual Conference, Darwin, pp. 109-115.









Centre for EXPLORATION TARGETING

E HINH VERSIERS OF VOR SWENT ANS WRATHALIA

Western Australia

**EXPLORATION INCENTIVE SCHEME**